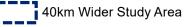




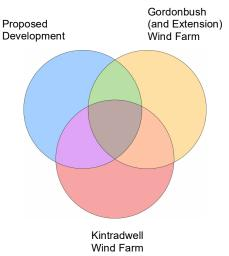
- Proposed Turbine
- Operational/Under Construction Turbine
- **Application Turbine**



20km Detailed Study Area

5km Distance Radii

Zone of Theoretical Visibility: Wind Farm Development Theoretically Visible



Note: Due to gaps in the terrain data, theoretical visibility is not shown over all areas of sea




Figure 7.8.11 Cumulative ZTV - Proposed Development with Gordonbush and Extension and Kintradwell

> **Achany Extension Wind Farm EIA Report**