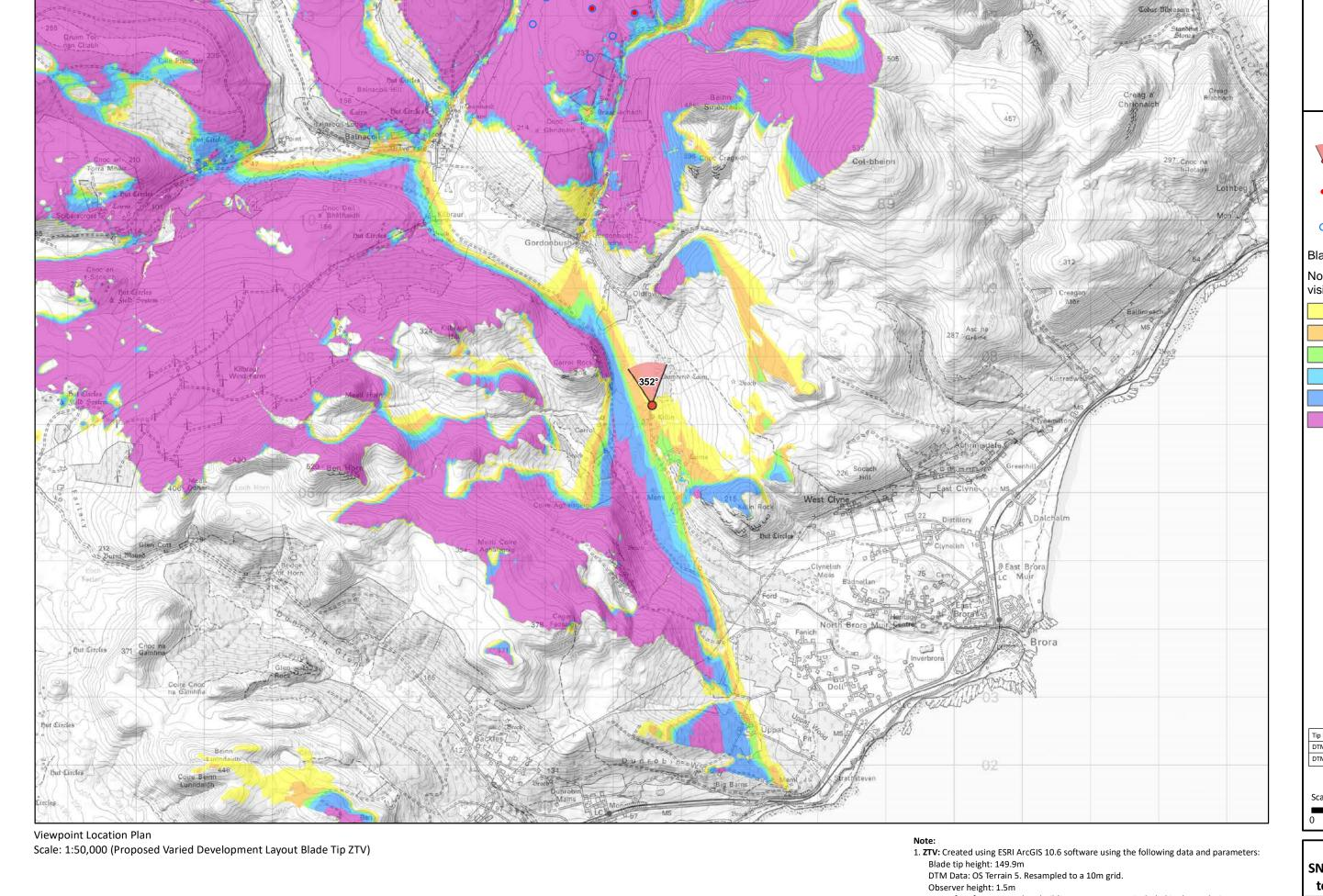
	The state of the s
	· · · · · · · · · · · · · · · · · · ·
	- 255
	Qruim Torres
	nan Ctiabh
	Terrore
	Without Williams
	Torra M
	TOTA AND
	The state of the s
	Control of the Contro
	Schoerscrass
	Se .
	36
	Coordo
	t-Socalet
	201
	Call Carles
	# (0.62
	# F 7 NOV 9 H
	() () () () () ()
	212
	212 34 244
	Koch
	W
	DA TE
	R. Carlotte
	hut Circles
	but Circles
	, Hut Circles
	hut Circles thut Circles
	hut Circles thut Circles
	hut Circles thut Circles
	but Circles
	hut Circles thut Circles
	hut Circles thut Circles
	hut Circles thut Circles
	hut Circles Put Circles Dut Circles
	hut Circles Put Circles Circles Eircles
	hut Circles Put Circles Circles Eircles
	hut Circles Put Circles Circles Eircles
	hut Circles Put Circles Circles Eircles
	hut Circles Put Circles Dut Circles
	hut Circles Put Circles Circles Eircles
	But Circles But Circles Circles

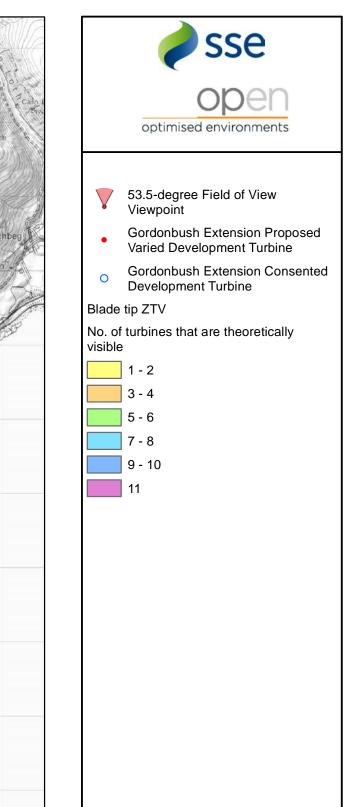


Observer height: 1.5m

No surface features, such as buildings or trees, were included in the analysis.

Earth curvature and light refraction has been included in calculations.

2. © Crown copyright and database rights 2018 Ordnance Survey 10034870.



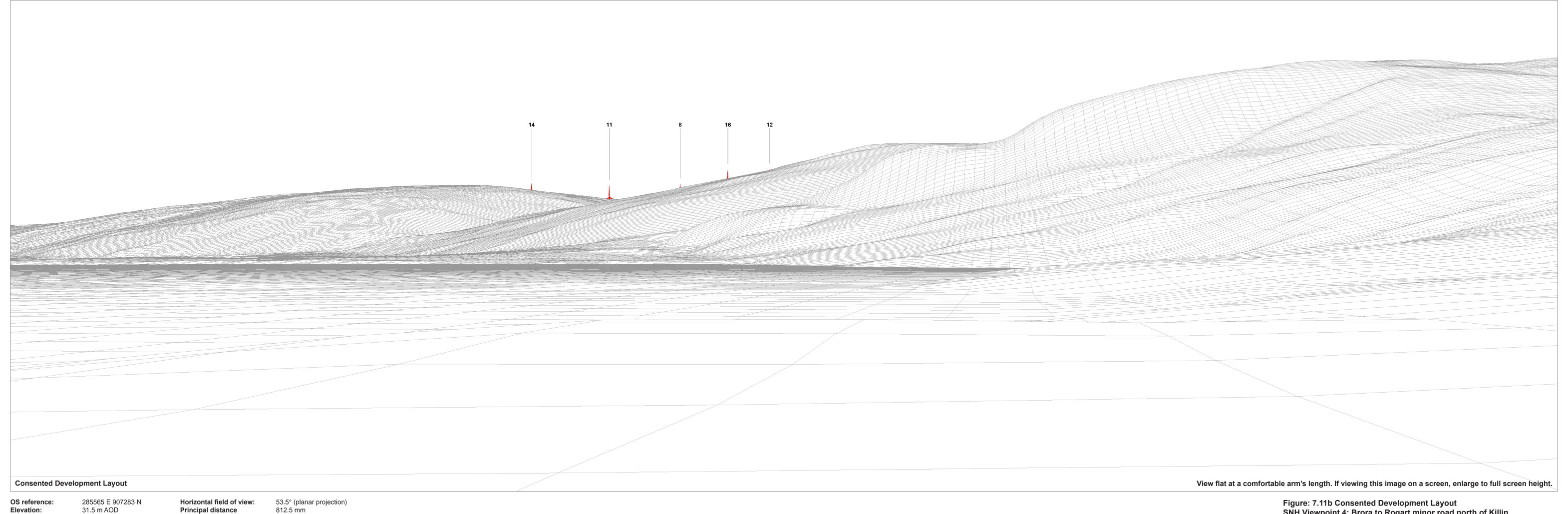
height:	149.9m	Observer height:	1.5m
ΓM:	OS T5	Surface features:	Excluded
M resolution:	10m	Earth curvature:	Included

Scale 1:50,000 @ A3

Figure 7.11

SNH Visualisations Viewpoint 4: Brora to Rogart minor road north of Killin

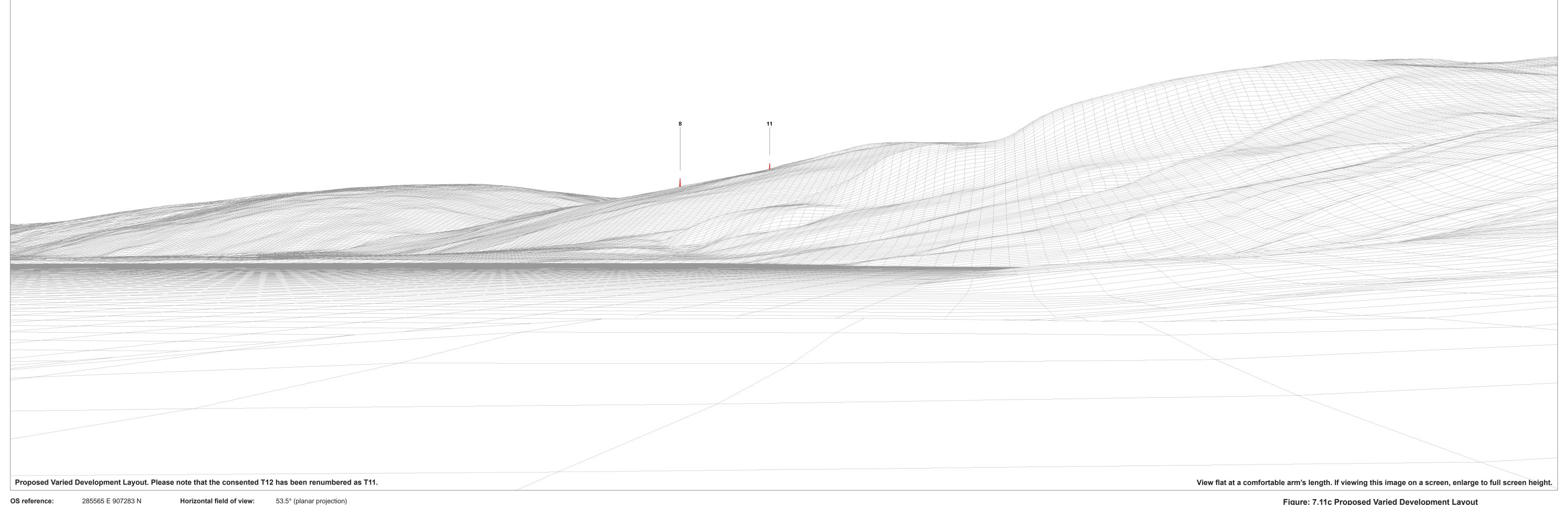
> **Gordonbush Extension Wind Farm EIA Report**



Direction of view: 352° **Nearest turbine:** 5.167

Horizontal field of view: 53.5° (planar projection)
Principal distance 812.5 mm
Paper size: 841 x 297 mm (half A1)
Correct printed image size: 820 x 260 mm

Figure: 7.11b Consented Development Layout SNH Viewpoint 4: Brora to Rogart minor road north of Killin



OS reference: Direction of view: 352° Nearest turbine:

31.5 m AOD

53.5° (planar projection) 812.5 mm Principal distance Paper size: 841 x 297 mm (half A1) Correct printed image size: 820 x 260 mm

Figure: 7.11c Proposed Varied Development Layout SNH Viewpoint 4: Brora to Rogart minor road north of Killin



Direction of view: Nearest turbine:

285565 E 907283 N 31.5 m AOD 5.759 km

Horizontal field of view: Principal distance Paper size:

Correct printed image size: 820 x 260 mm

53.5° (planar projection) 812.5 mm 841 x 297 mm (half A1)

Canon EOS 5D Mk2 50mm (Canon EF 50mm f/1.4) 1.5 m AGL 23/07/2014 12:32 Camera height: Date and time:

Figure: 7.11d Proposed Varied Development Layout (ES Figure: 7.20d) SNH Viewpoint 4: Brora to Rogart minor road north of Killin