

Viewpoint Location Plan Scale: 1:50,000 (Blade Tip ZTV)




Figure: 2.11a SNH VISUALISATIONS VIEWPOINT 4: BRORA TO ROGART MINOR ROAD NORTH OF KILLIN

Observer height: 1.5m No surface features, such as buildings or trees, were included in the analysis. Earth curvature and light refraction has been included in calculations. 2. © Crown copyright and database rights 2016 Ordnance Survey 10034870.

Active the second second

Note:

Gordonbush Extension Wind Farm FEI

Wireline drawing of ES (June 2015) Layout

 OS reference:
 285565

 Eye level:
 31.5 m

 Direction of view:
 352°

 Nearest turbine:
 5.167 k

285565 E 907283 N 31.5 m AOD 5.167 km

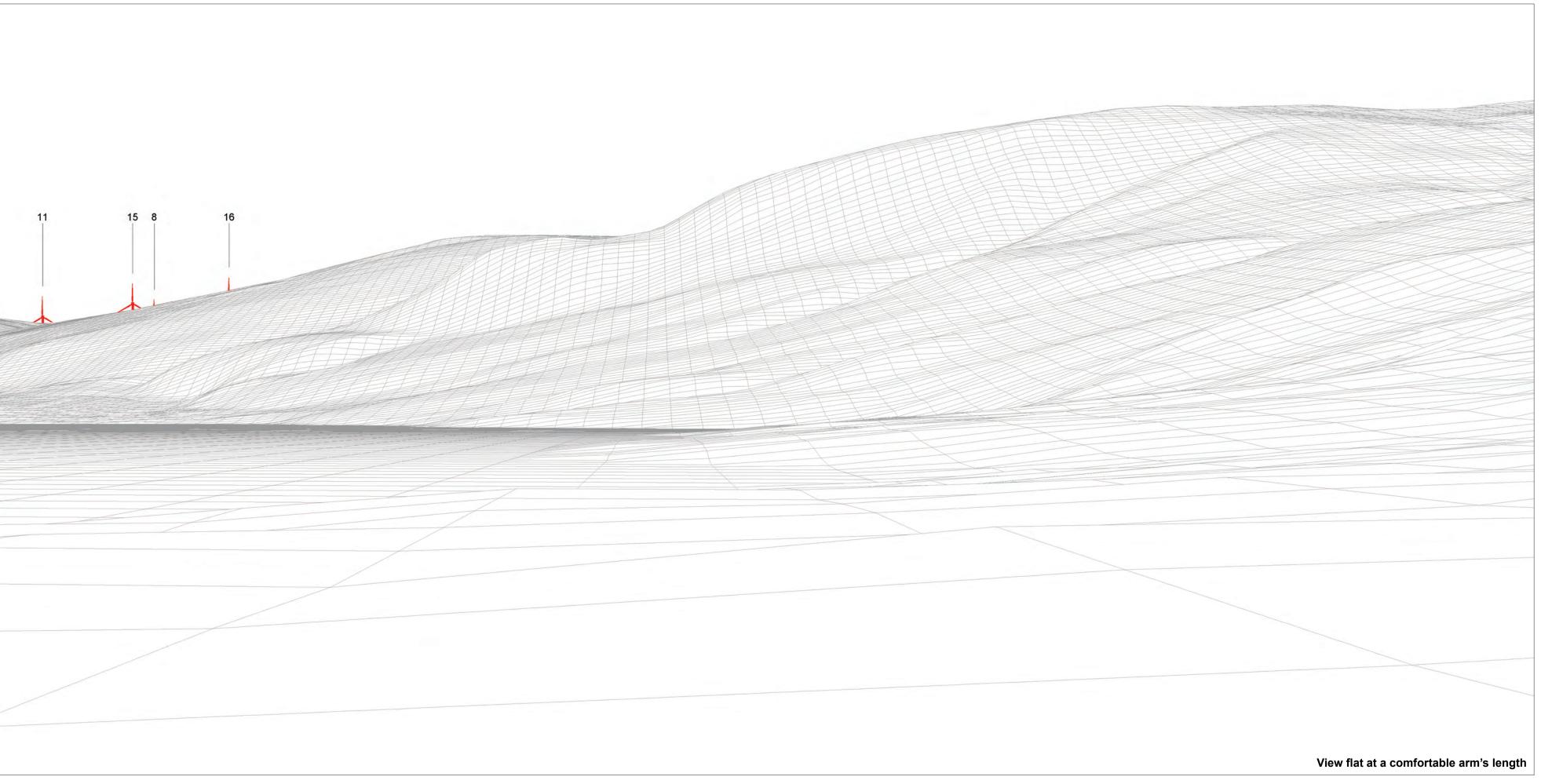
Horizontal field of view: Principal distance Paper size:841 x 297 mm (half A1)Correct printed image size:820 x 260 mm

53.5° (planar projection) 812.5 mm

Camera: Lens: Camera height: Date and time:

Canon EOS 5D Mk2 50mm (Canon EF 50mm f/1.4) 1.5 m AGL 23/07/2014 12:32

14



OS reference: 285565 Eye level: 31.5 m Direction of view: 352° Nearest turbine: 5.167 k

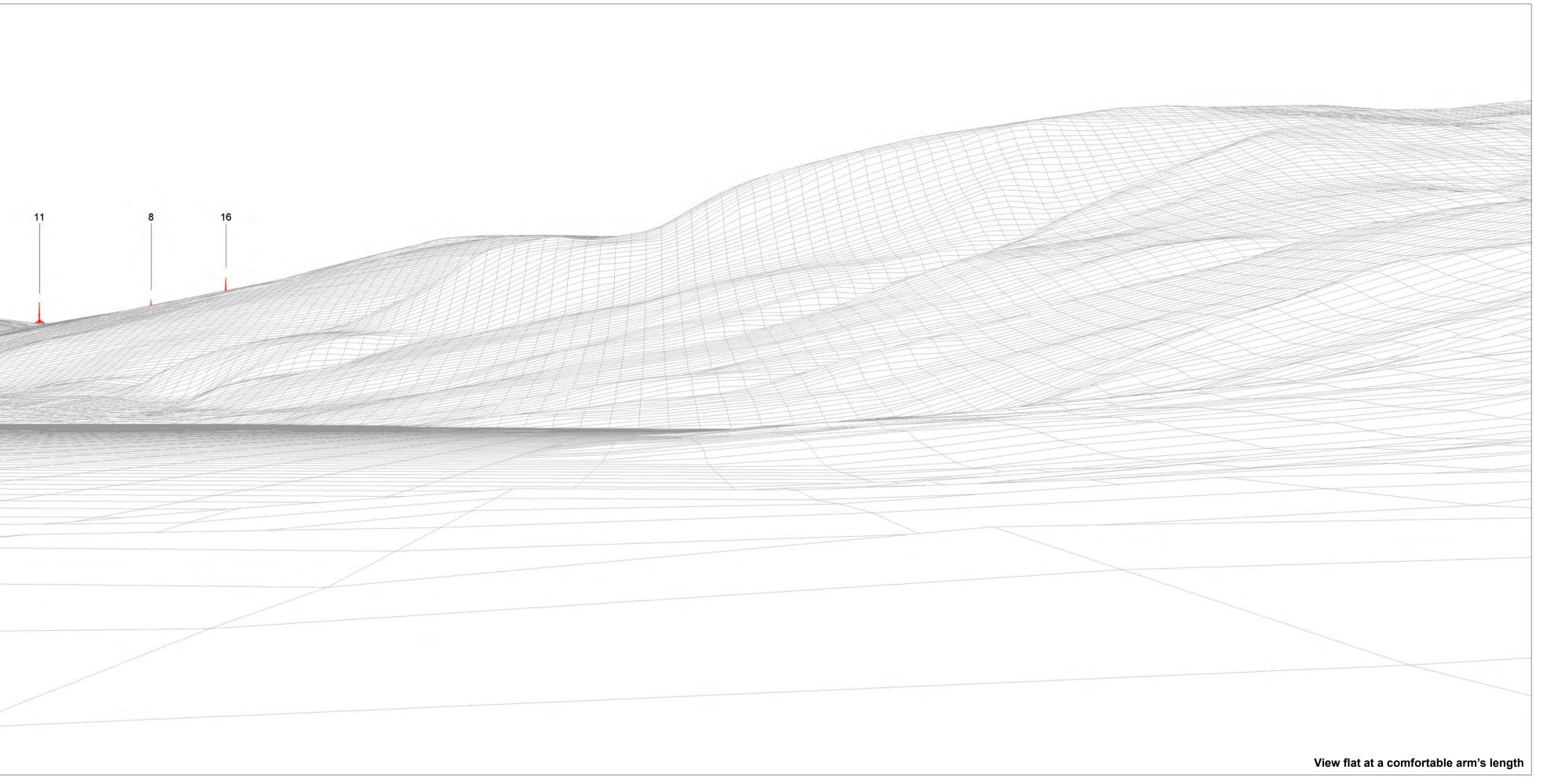
285565 E 907283 N 31.5 m AOD 5.167 km

Horizontal field of view: Principal distance812.5 mmPaper size:841 x 297 mm (half A1)Correct printed image size:820 x 260 mm

53.5° (planar projection)

Camera: Lens: Camera height: Date and time: Canon EOS 5D Mk2 50mm (Canon EF 50mm f/1.4) 1.5 m AGL 23/07/2014 12:32

14





OS reference: Eye level: Direction of view: Nearest turbine:

285565 E 907283 N 31.5 m AOD 352° 5.167 km

Horizontal field of view:53.5° (planar projection)Principal distance812.5 mmPaper size:841 x 297 mm (half A1)Correct printed image size:820 x 260 mm

Camera: Lens: Camera height: Date and time:

Canon EOS 5D Mk2 50mm (Canon EF 50mm f/1.4) 1.5 m AGL 23/07/2014 12:32

Figure: 2.11d FEI Layout (ES Figure: 7.20d) SNH Viewpoint 4: Brora to Rogart minor road north of Killin